



Ministrstvo za infrastrukturo in prostor Geodetska uprava Republike Slovenije

TOPO & INSPIRE WORKSHOP

Ljubljana, 5. februar 2014

VSEBINA DELAVNICE



POSODOBITEV PROSTORSKE PODATKOVNE INFRASTRUKTURE ZA ZMANJŠANJE TVEGANJ IN POSLEDIC POPLAV

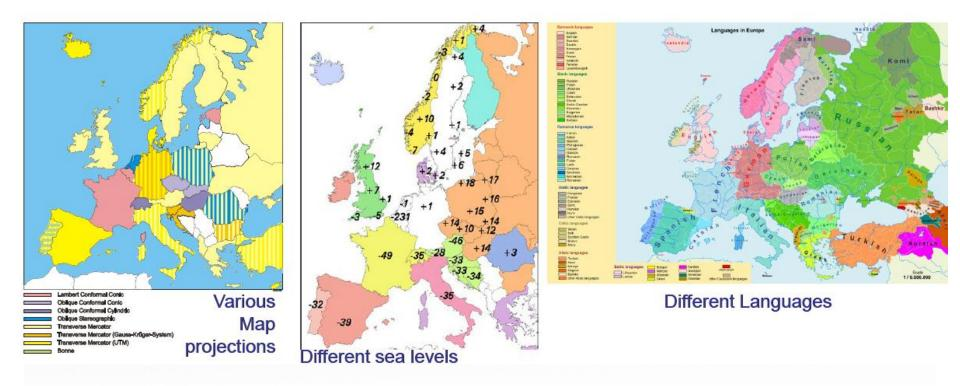


DAY 1 – Wednesda	ay FEBRUARY 5th 2014	
9.00 – 10.30	PLENARY SESSION Plenary INSPIRE + TOPO Welcome speeches and introductions: - Background of Sub projects INSPIRE and TOPO: Heads of Slovenia INSPIRE and TOPO subprojects group - Presentation from Norway and Iceland: Tore Haye, and Magnus Karge from Norway and Iceland Eydís Líndal Finnbogadóttir and Gunnar Haukur Kristinsson from Iceland.	
10.30 - 11.00	Coffee break	
11.00 – 11.30	Presentation of state of play for INSPIRE implementation and draft of Cappacity program for INSPIRE in Slovenia, <i>Tomaž Petek, SMA</i> Rolle of foreing experts in sub project: (Foreing expert - tbc)	
11.30 – 12.30	SECTION 1 "Capacitiy Building Program" Chair: I. Ažman - Conceptual framework - Organizational altitude, community dialogs - Vision and strategy - Skills and resources, outcome (discussions within group)	
12.30 - 13.00	Break	
13.30 – 14.00	SECTION 2 "Action and activity plan for capacity building program implementation" Chair: T.Petek - Priority tasks - Geo-portals and metadata - Network services - Interoperability and Steakholders engagement (discussions within group)	

EVROPEAN SDI



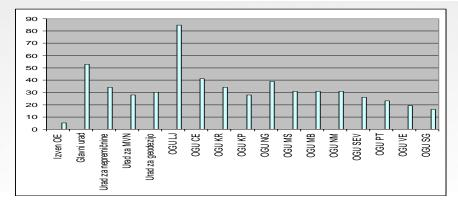
- Različne podatkovne zbirke
- Različni referenčni sistemi
- Različni načini zajemanja
- Različni šifranti in kodiranja
- Različne ravni podrobnosti
- Različni modeli



Surveying and Mapping Authority of the Republic of Slovenia

Staff structure by field of expertise in 2012		
Surveyors	252	
Agronomists	10	
IT specialists	16	
Lawyers, financial and administrative staff	215	
Total	493	

				-		
	2007	2008	2009	2010	2011	2012
Surveying works programme	12,158,409	2,662,839	3,488,762	3,870,418	2,363,387	2,235,824
Wages	12,915,929	13,551,555	14,137,920	14,098,625	13,976,793	13,538,511
Material costs	2,714,473	3,072,550	3,004,407	2,753,562	2,697,185	2,602,459
Investments and investment maintenance	495,624	437,209	161,390	109,496	101,145	108,782
Own activity	173,759	221,871	110,512	113,558	230,820	167,292
Total	28,458,194	19,946,024	20,902,991	20,945,659	19,369,330	18,652,868





POSODOBITEV PROSTORSKE PODATKOVNE INFRASTRUKTURE ZA ZMANJŠANJE TVEGANJ IN POSLEDIC POPLAV

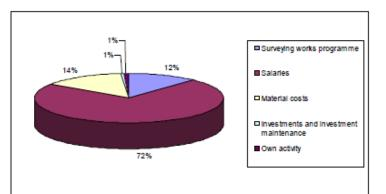
in FUI

eea

grants

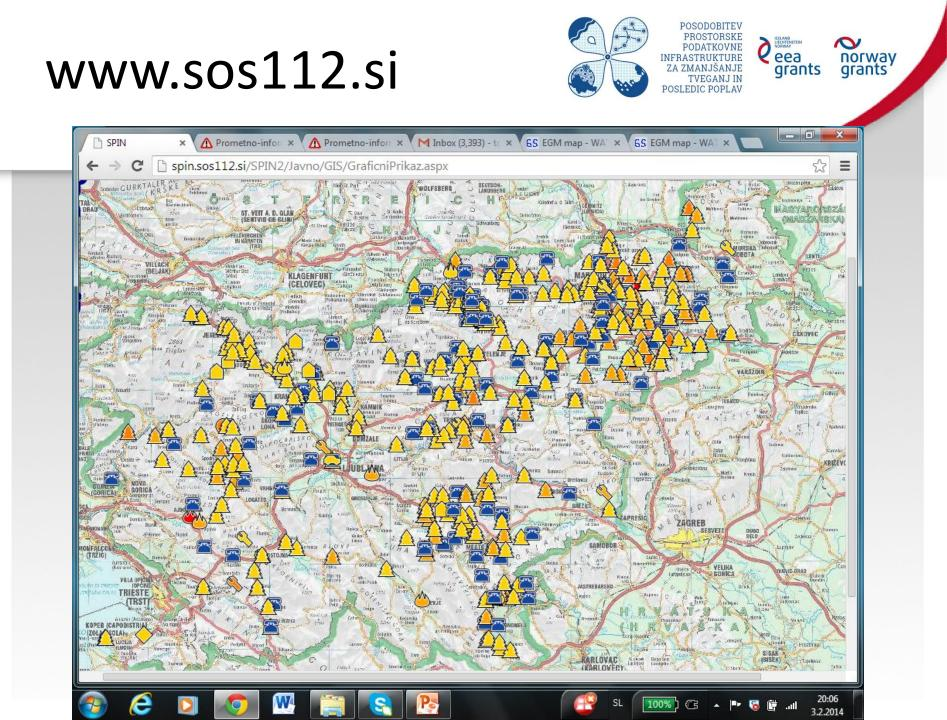
 \sim

Budget 2012	IN EUR
Surveying works programme	2,235,824
Wages	13,538,511
Material costs	2,602,459
Investments and investment maintenance	108,782
Own activity	167,292
Total	18,652,868









Podprojekt TOPO



PROSTORSKE PODATKOVNE RASTRUKTURE A ZMANJŠANJE TVEGANJ IN SI EDIC POPI AV



- vzpostavljena topografska baza velike natančnosti (merilo 1 : 5000),
- spremenjen obstoječi topografski podatkovni model (DS INSPIRE),
- pretvorba obstoječih podatkov v novi podatkovni model,
- iz stereoparov aerofotografij zajeti topografski podatki za omejeno območje,
- izvedena kontrola kakovosti zajetih podatkov in uvoz teh podatkov v novo bazo,
- razvite metode in procesi za vzdrževanje topografskih podatkov,
- določen bo model kakovosti,
- omrežna storitev za prikaz topografskih podatkov.





NALOGE **V PODPROJEKTU INSPIRE**

eea

norway grants

grants

- Izgradnja zmogljivosti
- Metapodatki
- Distribucijske baze
- Storitve za
 - iskanje,
 - pregledovanje,
 - prenos in
 - transformacijo podatkov
- Dostop do storitev preko evropskega geoportala INSPIRE

Experience from Iceland and Norway



Norveška geodetska uprava **Statens kartverk**

- Tore Haye,
- Magnus Karge

Islandska geodetska uprava **Landmælingar** Íslands

- Eydís Líndal
 Finnbogadóttir
- Gunnar Haukur Kristinsson

Podprojekt INSPIRE Izgradnja kapacitet

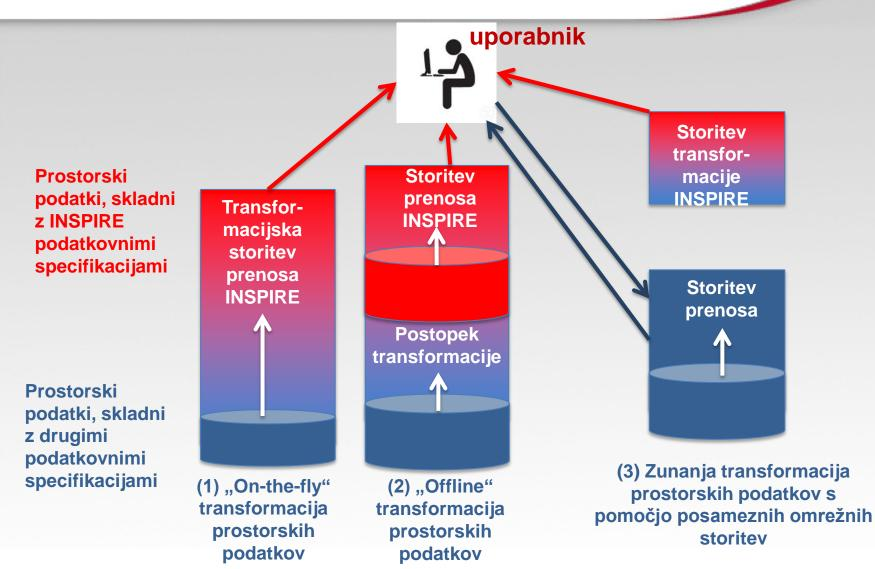


PROSTORSKE PODATKOVNE NFRASTRUKTURE ZA ZMANJŠANJE TVEGANJ IN POSLEDIC POPLAV



- program za izgradnjo zmogljivosti,
- navodila za medopravilnost zbirk in storitev,
- posodobljen informacijski sistem za metapodatke na slovenskem geoportalu, dodani opisi za storitve
- v distribucijski sistem vključeni sloji topografskih podatkov,
- omrežne storitve, skladne z INSPIRE uredbo o omrežnih storitvah
- navodila in usmeritve za uskladitev drugih storitev za prostorske podatke z zahtevami INSPIRE.

IZVEDBENE MOŽNOSTI ZA STORITVE



POSODOBITEV PROSTORSKE

PODATKOVNE

TVEGANJ IN POSLEDIC POPLAV

INFRASTRUKTURE ZA ZMANJŠANJE LIECHTENSTEIN

grants

Q eea

 $\mathbf{\nabla}$



POSODOBITEV PROSTORSKE PODATKOVNE *Q* eea INFRASTRUKTURE ZA ZMANJŠANJE **TVEGANJ IN** POSLEDIC POPLAV



Strategic goals IPI	Description of strategic goal
Coordination of activities IPI	Establishment of coordinating body and functioning of organizational structure, where roles, its tasks and relationships between them are thoroughly determined. This is the key to effective execution of tasks, related to INSPIRE Directive.
Activities of Slovenian geo-portal	Establishment of unified entry point for spatial information and spatial services.
Management and maintenance of metadata system	Creation and maintenance of metadata descriptions for spatial data, described in Annex I, II and III. Creation and maintenance of metadata descriptions for services, related to this data.
Network of spatial data services	Establishment and functioning of network services, based on spatial data.
Exchange and joint use of data	It is necessary to maintain the flow of data between bodies of civil services in Slovenian, European bodies and member states. Therefore we need clear policies on data sharing in Slovenia.
Monitoring and reporting	Providing regular monitoring and reporting in accordance with INSPIRE Directive.



POSODOBITEV PROSTORSKE PODATKOVNE **Q**eea INFRASTRUKTURE ZA ZMANJŠANJE TVEGANJ IN POSLEDIC POPLAV



ICELAND LIECHTENSTEIN NORWAY

Strategic goals TPT	Description of strategic you!
Coordination of activities IPI	Establishment of coordinating body and functioning of organizational structure, where roles, its tasks and relationships between them are thoroughly determined. This is the key to effective execution of tasks, related to INSPIRE Directive.
Activities of Slovenian geo-portal	Establishment of unified entry point for spatial information and spatial services.
Management and maintenance of metadata system	Creation and maintenance of metadata descriptions for spatial data, described in Annex I, II and III. Creation and maintenance of metadata descriptions for services, related to this data.
Network of spatial data services	Establishment and functioning of network services, based on spatial data.
Exchange and joint use of data	It is necessary to maintain the flow of data between bodies of civil services in Slovenian, European bodies and member states. Therefore we need clear policies on data sharing in Slovenia.
Monitoring and reporting	Providing regular monitoring and reporting in accordance with INSPIRE Directive.



eea norway grants

First strategic goal: Coordination of IPI

Provide resources	Every manager of the collection must guarantee required resources for smooth functioning of IPI
Administrative support (project office) for NTS	In line with ZIPI, tasks of NTS are fullfiled by the Surveying and Mapping Authority of Republic of Slovenia, which can either use its own resources or handle the task to outside contractor.
Technical and applicatorily support	In line with the ZIPI, tasks of NTS are fullfiled by the Surveying and Mapping Authority of Republic of Slovenia, which can handle the task to outside contractor.



POSODOBITEV PROSTORSKE PODATKOVNE **R**eea INFRASTRUKTURE ZA ZMANJŠANJE **TVEGANJ IN** POSLEDIC POPLAV

ICELAND LIECHTENSTEIN NORWAY



Strategic goals IPI	Description of strategic goal
Coordination of activities IPI	Establishment of coordinating body and functioning of organizational structure, where roles, its tasks and relationships between them are thoroughly determined. This is the key to effective execution of tasks, related to INSPIRE
	Directive.
Activities of Slovenian geo-portal	Establishment of unified entry point for spatial information and spatial services.
Management and maintenance or metadata system	Creation and maintenance of metadata descriptions for spatial data, described in Annex I, II and III. Creation and maintenance of metadata descriptions for services, related to this data.
Network of spatial data services	Establishment and functioning of network services, based on spatial data.
Exchange and joint use of data	It is necessary to maintain the flow of data between bodies of civil services in Slovenian, European bodies and member states. Therefore we need clear policies on data sharing in Slovenia.
Monitoring and reporting	Providing regular monitoring and reporting in accordance with INSPIRE Directive.



N



Informing and training of users and managers of collections	Tasks of informing and training are regular tasks of project group of INSPIRE as well as NTS.
Technical and user support	In line with the ZIPI, functioning of geo portal is ensured by NTS, which means that those tasks are carried out by Surveying and Mapping Authority of Republic of Slovenia, which can either use it's own resources or handle the task to outside contractor.
Linking with EU Geo Portal	In line with ZIPI, this link is ensured by NTS as well as by any other manager of collections with their own geo portals.



POSODOBITEV PROSTORSKE PODATKOVNE **R**eea INFRASTRUKTURE ZA ZMANJŠANJE **TVEGANJ IN** POSLEDIC POPLAV

ICELAND LIECHTENSTEIN NORWAY

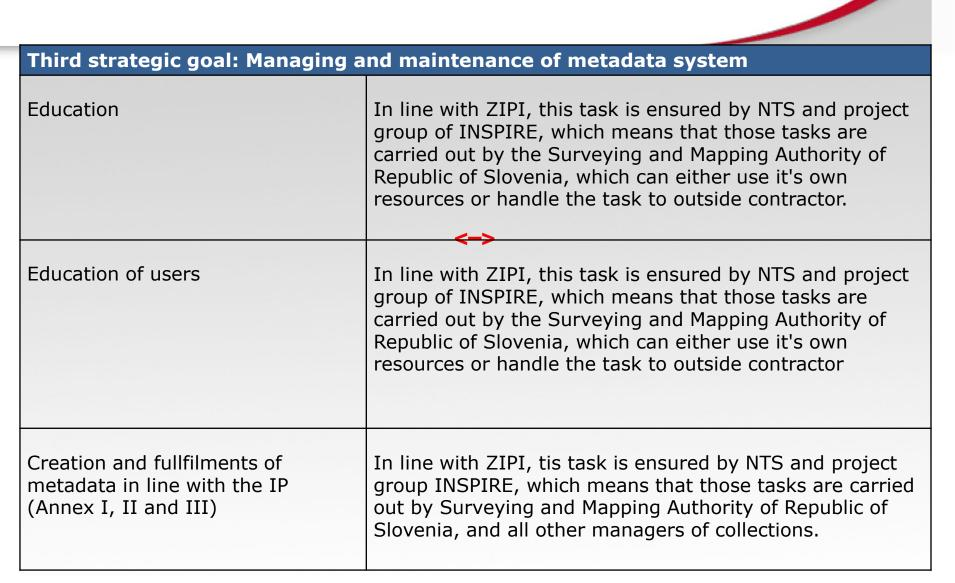


Strategic goals IPI	Description of strategic goal
Coordination of activities IPI	Establishment of coordinating body and functioning of organizational structure, where roles, its tasks and relationships between them are thoroughly determined. This is the key to effective execution of tasks, related to INSPIRE Directive.
Activities of Slovenian geo-portal	Establishment of unified entry point for spatial
Management and maintenance of metadata system	Creation and maintenance of metadata descriptions for spatial data, described in Annex I, II and III. Creation and maintenance of metadata descriptions for services, related to this data.
Network of spatial data services	Establishment and functioning of network services, based on spatial data.
Exchange and joint use of data	It is necessary to maintain the flow of data between bodies of civil services in Slovenian, European bodies and member states. Therefore we need clear policies on data sharing in Slovenia.
Monitoring and reporting	Providing regular monitoring and reporting in accordance with INSPIRE Directive.



PROSTORSKE PODATKOVNE NFRASTRUKTURE ZA ZMANJŠANJE TVEGANJ IN POSLEDIC POPLAV

eea grants





POSODOBITEV PROSTORSKE PODATKOVNE **Q**eea INFRASTRUKTURE ZA ZMANJŠANJE TVEGANJ IN POSLEDIC POPLAV

ICELAND LIECHTENSTEIN NORWAY



Strategic goals IPI	Description of strategic goal
Coordination of activities IPI	Establishment of coordinating body and functioning of organizational structure, where roles, its tasks and relationships between them are thoroughly determined. This is the key to effective execution of tasks, related to INSPIRE Directive.
Activities of Slovenian geo-portal	Establishment of unified entry point for spatial information and spatial services.
Management and maintenance of metadata system	Creation and maintenance of metadata descriptions for spatial data, described in Annex I, II and III. Creation and maintenance of metadata descriptions for services, related to this data.
Network of spatial data services	Establishment and functioning of network services, based on spatial data.
Exchange and joint use of data	It is necessary to maintain the flow of data between bodies of civil services in Slovenian, European bodies and member states. Therefore we need clear policies on data sharing in Slovenia.
Monitoring and reporting	Providing regular monitoring and reporting in accordance with INSPIRE Directive.



Integration of metadata descriptions in geo-portal		
Watching over and fullfilment of sources and managers of data	In line with ZIPI, tis task is ensured by NTS and project group INSPIRE, which means that those tasks are carrie out by Surveying and Mapping Authority of Republic of Slovenia, and all other managers of collections.	
Linking of the portals and services with EU portal	In line with ZIPI, this task is ensured by NTS and project group INSPIRE, which means that those tasks are carried out by Surveying and Mapping Authority of Republic of Slovenia, and all other managers of collections.	
Preparation of agreements between participants in network	In line with ZIPI, this tasks is ensured by NTS and project group INSPIRE. This agreements will be availiable to users in every possible area.	
Agreements between participants	In line with ZIPI, this tasks is ensured by NTS and project group INSPIRE. This agreements will be availiable to users in every possible area.	



POSODOBITEV PROSTORSKE PODATKOVNE **R**eea INFRASTRUKTURE ZA ZMANJŠANJE **TVEGANJ IN** POSLEDIC POPLAV



grants

Strategic goals IPI	Description of strategic goal	
Coordination of activities IPI	Establishment of coordinating body and functioning of organizational structure, where roles, its tasks and relationships between them are thoroughly determined. This is the key to effective execution of tasks, related to INSPIRE Directive.	
Activities of Slovenian geo-portal	Establishment of unified entry point for spatial information and spatial services.	
Management and maintenance of metadata system	Creation and maintenance of metadata descriptions for spatial data, described in Annex I, II and III. Creation and maintenance of metadata descriptions for services, related to this data.	
Network of spatial data services	Establishment and functioning of network services, based on spatial data.	
Exchange and joint use of data	It is necessary to maintain the flow of data between bodies of civil services in Slovenian, European bodies and member states. Therefore we need clear policies on data sharing in Slovenia	
Monitoring and reporting	Providing regular monitoring and reporting in accordance with INSPIRE Directive.	



TORSKE IKOVNE JKTURE JŠANJE GANJ IN



Fifth strategic goal: Exchange and joint use of data

Watching over current price policy and rules for acces to data	In line with ZIPI, this task is ensured by NTS and project group INSPIRE.
Preparation of recommendations to unify access to data on base of IP	In line with ZIPI, this task is ensured by NTS and project group INSPIRE.
Acceptance of IP for acces and rules of use of data in civil service	In line with ZIPI, this task is ensured by NTS and project group INSPIRE.
Establishment of network services	In line with ZIPI, this task is ensured by NTS and project group INSPIRE, for performances of network services are responsible all managers of collections, which are written in record of collections.
Performance of network services	In line with ZIPI, this task is ensured by NTS and project group INSPIRE, for performances of network services are responsible all managers of collections, which are written in record of collections.



POSODOBITEV PROSTORSKE PODATKOVNE INFRASTRUKTURE ZA ZMANJŠANJE TVEGANJ IN POSLEDIC POPLAV



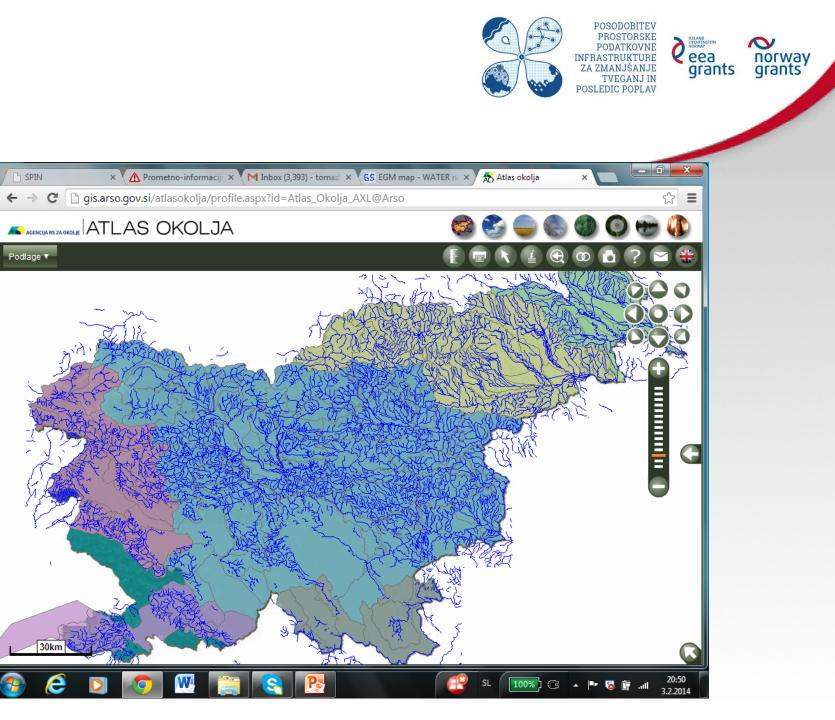
Strategic goals IPI	Description of strategic goal
Coordination of activities IPI	Establishment of coordinating body and functioning of organizational structure, where roles, its tasks and relationships between them are thoroughly determined. This is the key to effective execution of tasks, related to INSPIRE Directive.
Activities of Slovenian geo-portal	Establishment of unified entry point for spatial information and spatial services.
Management and maintenance of metadata system	Creation and maintenance of metadata descriptions for spatial data, described in Annex I, II and III. Creation and maintenance of metadata descriptions for services, related to this data.
Network of spatial data services	Establishment and functioning of network services, based on spatial data.
Exchange and joint use of data	It is necessary to maintain the flow of data between bodies of civil services in Slovenian, European bodies and member states. Therefore we need clear policies on data sharing in Slovenia.
Monitoring and reporting	Providing regular monitoring and reporting in accordance with INSPIRE Directive.

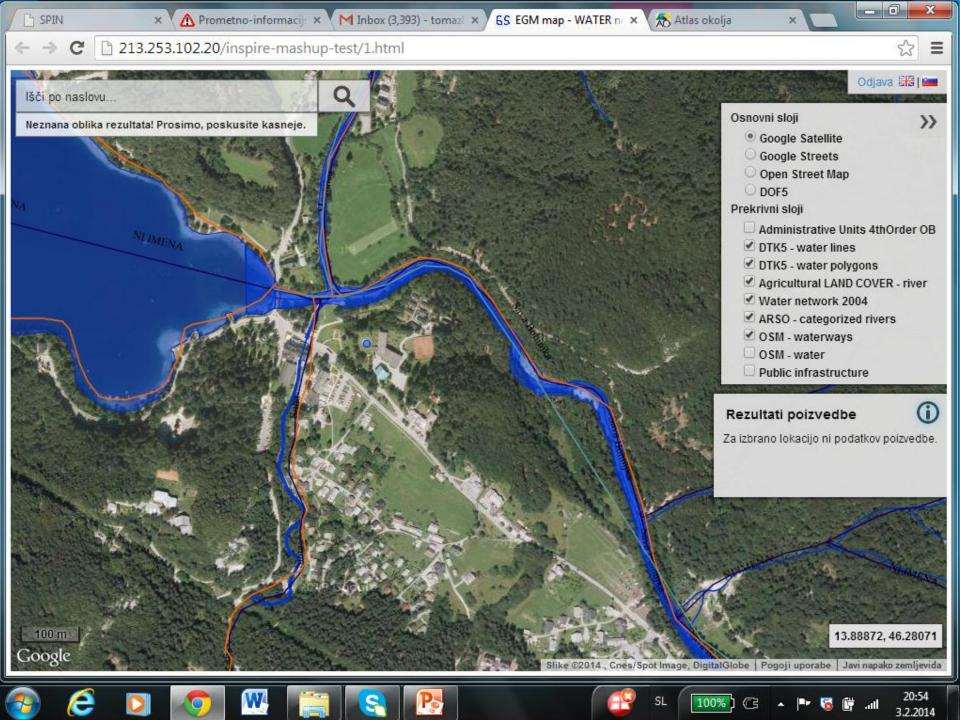


eea grants prants

Sixth strategic goal: Watching over and reporting

Preparation of report every 3 years	In line with ZIPI, tis task is ensured by NTS and project group INSPIRE, which means that those tasks are carried out by Surveying and Mapping Authority of Republic of Slovenia, and all other managers of collections.
Execution of annual watch - over	In line with ZIPI, tis task is ensured by NTS and project group INSPIRE, which means that those tasks are carried out by Surveying and Mapping Authority of Republic of Slovenia, and all other managers of collections.





DISCUSSION



POSODOBITEV PROSTORSKE PODATKOVNE INFRASTRUKTURE ZA ZMANJŠANJE TVEGANJ IN POSLEDIC POPLAV









Hvala lepa za pozornost!

Tusen takk for oppmerksomheten!

Þakka þér kærlega fyrir athyglina!